

Milton Road Preliminary Landscape Design - Figures

GREATER CAMBRIDGE PARTNERSHIP

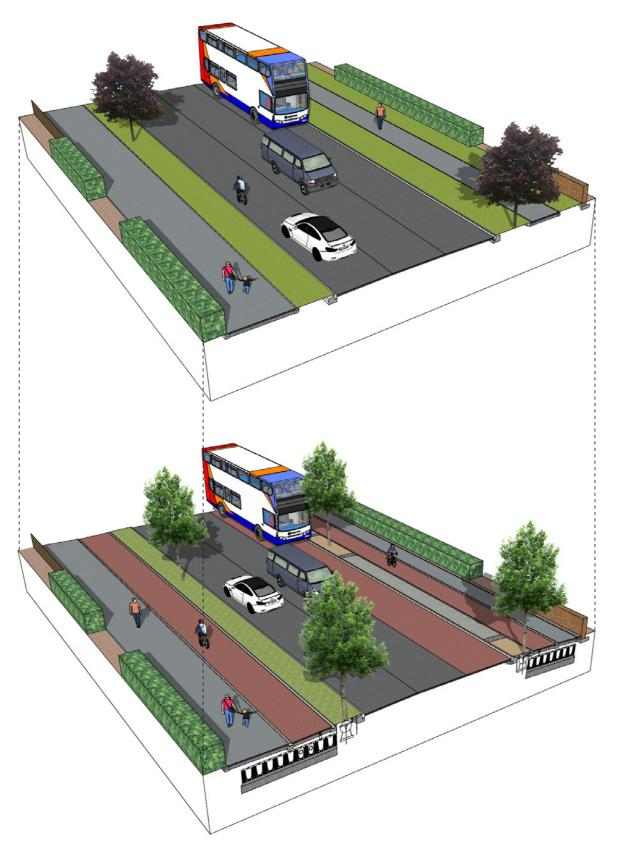
Milton Road Key Plan





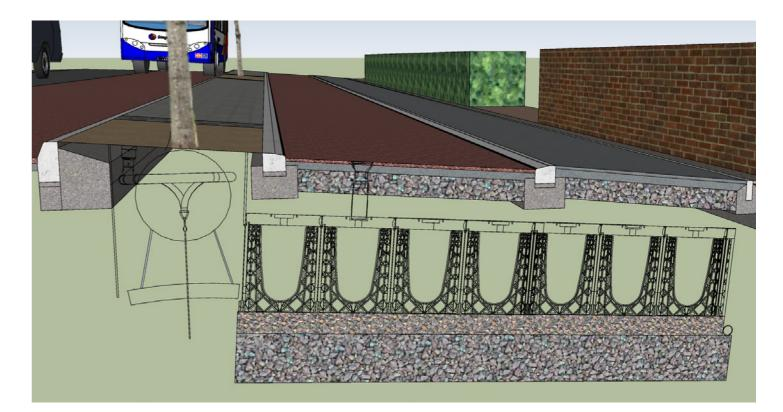
Overall Tree Strategy

Indicative Existing Section



Indicative arrangement of tree in grass verge with Rootspace System



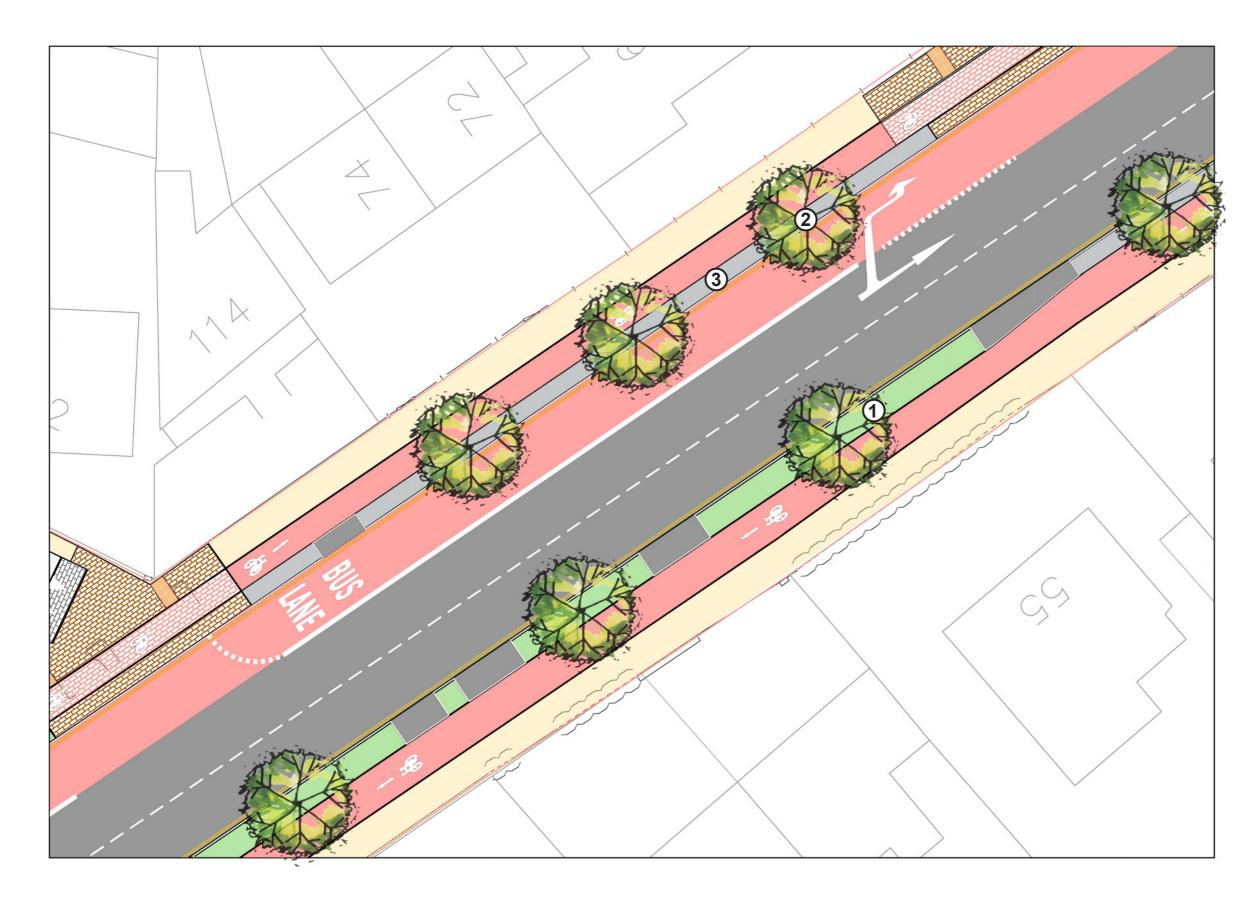


Indicative arrangement of tree in hard verge with Rootspace System



Overall Tree Strategy

Typical Street Tree Planting in Hard & Soft Surfaces







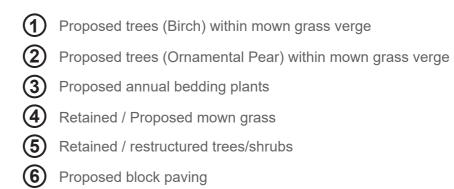


Elizabeth Way Roundabout

Concept Plan:



KEY:





Kings Hedges Cross Roads





Kings Hedges Cross Roads

Concept Plan:



KEY:

Proposed trees within rain garden

2 Proposed trees within mown grass verge

3 Proposed block paving






Woodhead Drive


Precedent Images:





Rain garden

Highway



Sketch Visualisation

Woodhead Drive

Concept Plan:





KEY:

1 Copenhagen crossing

2 Restructured woodland

3 Rain garden

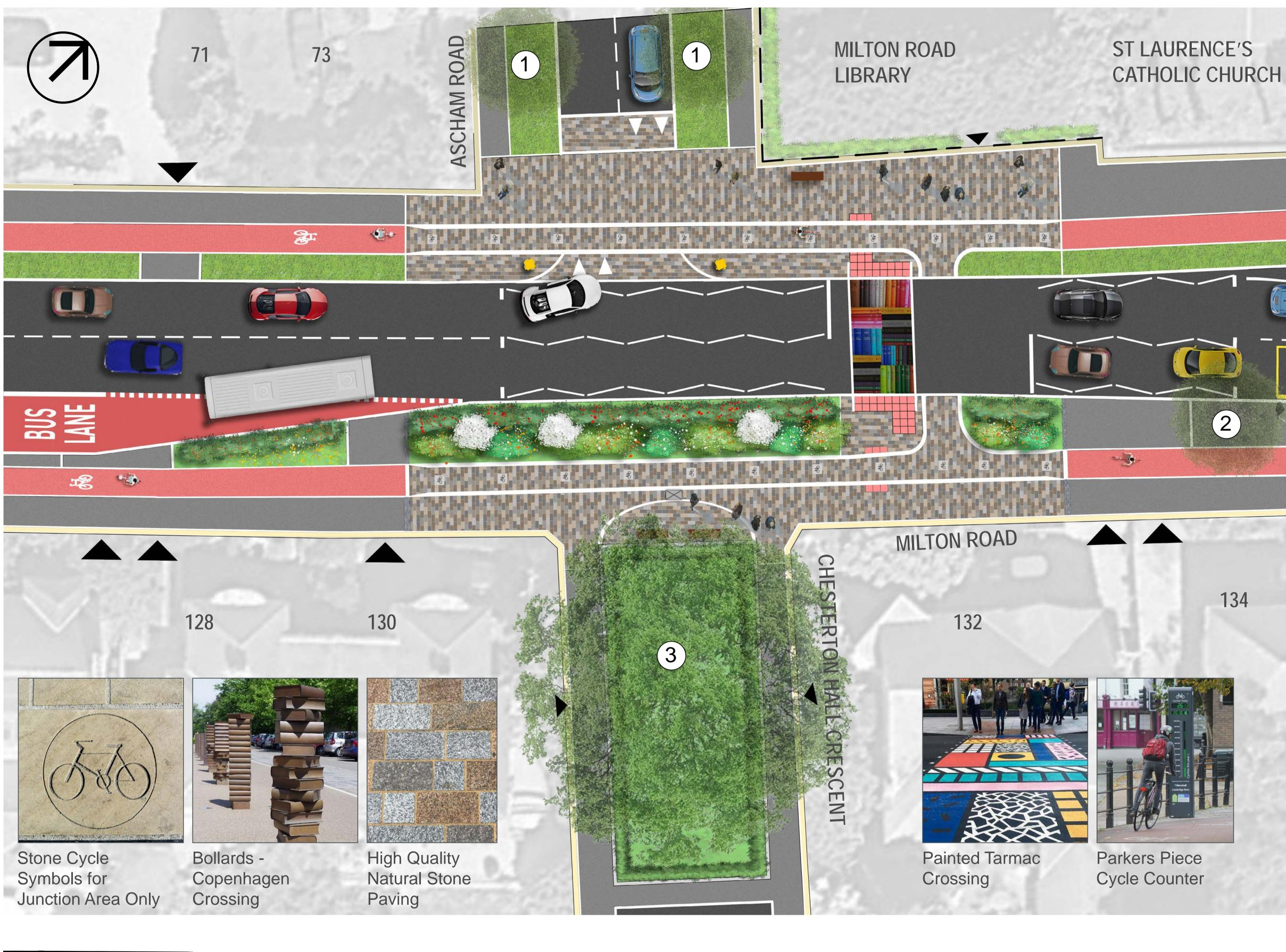
(4) Mown grass swale

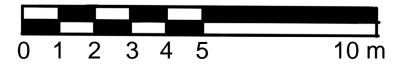
5 Planted swale

6 Native hedgerow



The Junction of Ascham Road **Scholars Crossing**







- 1 Pyrus calleryana 'Chanticleer'
- 2 Betula albosinensis 'Fascination'
- 3 Styphnolobium japonicum (existing)

LEGEND









Granite Stone Paving

Allocated Cycle Lane on Junction

Painted Tarmac Crossing with Education Theme

Feature Bollard

Seating









Tactile Paving

Mixed Planting (<2m height)

Bespoke Monolith / Sculpture

Grass Verge





MILTON ROAD PRELIMINARY DESIGN

134

(2)